

# Application for Public Hearing SPECIAL USE PERMITS

YOU MUST PROVIDE THE FOLLOWING INFORMATION: IF ADDITIONAL SPACE IS NEEDED, ATTACH EXTRA PAGES TO THE PETITION.

Name of Business (If applicable):AT&T WIRELESS				
Address/Location of Property in Question: 408 S OAK PARK AVE, OAK PARK, IL 60302				
Property Identification Number(s)(PIN):16-07-418-001-0000				
Name of Property Owner(s): OAK PARK ARMS DONOVAN				
Address of Property Owner(s): 408 S OAK PARK AVE				
E-Mail of Property Owner(s):Phone:				
If Land Trust, name(s) of all beneficial owners: (A Certificate of Trust must be filed.)				
Name of Applicant(s):MASTEC, MATTHEW FITZGIBBON, AGENT FOR AT&T  1351 E IRVING PARK ROAD, ITASCA, IL 60143				
Applicant's Address:				
Applicant's Phone Number: 630-504-9419 E-Mail matthew.fitzgibbon@mastec.com				
Other;				
Project Contact: (if Different than Applicant)				
Contact's Address:				
Contact's Phone Number:E-Mail				
Other:				
Property Interest of Applicant:OwnerX _Legal RepresentativeContract PurchaserOther (If Other - Describe): _AUTHORIZED AGENT FOR AT&T				
NC COMMERCIAL				
Existing Zoning: DISTRICT Describe Proposal:				
COLOCATE AT&T'S TELECOMMUNICATION FACILITY ON EXISTING ROOFTOP; SEE DRAWINGS FOR COMPLETE SCOPE OF WORK				

Size of Parcel	(from Plat of Survey):	Square Feet
•	Zoning Districts R-7	Land Uses MULTIPLE - FAMILY RESIDENTIAL
	MS	PARKING
	R-7	MULTIPLE - FAMILY RESIDENTIAL
To the West: _		MULTIPLE - FAMILY RESIDENTIAL
□ Re	the Improvement: EXIST	ential MI Mixed Use OTHER:ING 5-STORY, BRICK BUILDING; RESIDENTIAL USE; OAK PARK RETIREMENT COMMUNITY
if Yes,	, how?	ubject to a Special Use Permit?Yes _XNo
If Yes	, how?	
If Yes	, ptease provide relevant (	Ordinance No.'s
-		any Historic District? Yes No  IXI Ridgeland/Oak Park
From what Se	ction(s) of the Zoning O	rdinance are you requesting approval / relief?
ARTI	CLE 14. ZONING APPRO	VALS 14.2 SPECIAL USE Section:
Article:		Section:
Article:		Section:
The proposed use for in the zoning of USE WILL BE CO PHASE I ENVIRON VICINITY - EXISTIN NEIGHBORHOOI THE COMPREHENSIVE SERVICE IS AN ESERVICE IS AN ESTATEMENT OF THE CONTRACT OF THE PROPOSED	intent and purpose of the co-location of a wireless telegradinance; including: the use will impliant with ALL LOCAL, which was a wireless to the common of t	of this request will be in harmony with the neighborhood and not the Zoning Ordinance or Comprehensive Plan; communication facility on an existing rooftop will comply with the standards for such special use, as provided not have unduly adverse impact on the neighborhood or endanger the public health, safety, or welfare - FEDERAL OR EXTRA-JURISDICTIONAL REQUIREMENTS, INCUDING NEIR, SHPO, FCC, NEPA, is compatible with the general land use of adjacent properties and other property within the immediate CATION FACILITY USES ARE ALREADY ESTABLISHED AT THIS SITE AND IN THE fific location proposed is consistent with the spirit and intent of this Ordinance, adopted land use policies and LOCATION WILL IMPROVE WIRELESS TELECOMMUNICATION SERVICE IN THE COMMUNITY ON AN INTEL CONSTRUCTION OF NEW TOWERS IN THE COMMUNITY; WIRELESS TELECOMMUNICATION and, The special use meets the requirements for such classification in this Ordinance THE PLAN THE RIGHT TO GRANT SPECIAL USE IN THIS DISTRICT.

Petition for Public Hearing Page 2 of 3 I (we) certify that all the above statements and the statements contained in any papers or plans submitted herewith are true to the best of my (our) knowledge and belief.

I (we) consent to the entry in or upon the premises described in this application by any authorized official of the Village of Oak Park for the purpose of securing information, posting, maintaining and removing such notices as may be required by law

Matthew Fitzgibbon, MasTec Network Solutions

(Printed Name) Applicant

8/31/2023

(Signature) Applicant Date

OAK PARK ARMS LLC

(Printed Name) Owner

(Signature) Owner

2/26/24 Date

### Owner's Signature must be notarized

SUBSCRIBED AND SWORN TO BEFORE ME THIS

26 DAY OF February , 2024

(Notary Public)

BONNIE P BENSON Official Seal Notary Public - State of Illinois My Commission Expires Sep 4, 2025

Updated August 2021

Petition for Public Hearing Page 3 of 3 AT&T Mobility Corporation Real Estate & Construction Dept. 95 W. Algonquin Road, 5th Floor Arlington Heights, IL 60005



3/7/24

Re: IL4245 - 15515934 - AT&T Mobility

Oak Park Arms - 408 S. Oak Park Ave, Oak Park, IL 60302

To Whom It May Concern,

I, Andrew Flowers, Lead Real Estate Manager, IL/WI for AT&T Mobility agree to the following requirements as defined below as part of our installation of cellular equipment at the above address.

Special Use Approval Standards: Section 14.2 (E)

The recommendation of the Zoning Board of Appeals and decision of the Village Board must make findings to support each of the following conclusions:

1. The establishment, maintenance, and operation of the proposed special use will not endanger the public health, safety, or welfare.

USE WILL BE COMPLIANT WITH ALL LOCAL, FEDERAL OR EXTRA-JURISDICTIONAL REQUIREMENTS, INCLUDING BUT NOT LIMITED TO SHPO, FCC, NEPA, PHASE I ENVIRONMENTAL

2. The proposed special use is compatible with the general land use of adjacent properties and other property with the immediate vicinity.

EXISTING ROOFTOP, WIRELESS TELECOMMUNICATION FACILITY USES ARE ALREADY ESTABLISHED AT THIS SITE AND IN THE NEIGHBORHOOD

3. The special use in the specific location is consistent with the spirit and intent of this Ordinance and adopted land use policies.

WIRELESS TELECOMMUNICATION SERVICE IS AN ESSENTIAL PUBLIC UTILITY; AND THE ROOFTOP COLOCATION OF AT&T'S FACILITY IS CONSISTENT WITH THE SPRIT AND INTENT OF THE ORDINANCE BY ELIMINATING THE NEED OF A NEW SELF – SUPPORT TOWER IN THE ESTABLISHED NEIGHBORHOOD; THE PROPOSED COLOCATION WILL IMPROVE WIRELESS TELECOMMUNICATION SERVICE IN THE COMMUNITY ON AN EXISTING STRUCTURE, THEREBY REDUCING THE CONSTRUCTION OF NEW TOWERS IN THE COMMUNITY.

AT&T Mobility Corporation Real Estate & Construction Dept. 95 W. Algonquin Road, 5<sup>th</sup> Floor Arlington Heights, IL 60005



4. The special use conforms to the regulations of the zoning district in which it is to be located.

THE PLAN COMMISSION AND VILLAGE BOARD RETAIN THE RIGHT TO GRANT SPECIAL USE IN THIS DISTRICT, AT AT&T'S AND MASTEC'S REQUEST. USE WILL COMPLY WITH ALLOCAL AND FEDERAL LAWS REGULATING THE; AND USE WILL COMPLY WITH REASONABLE CONDITIONS, AS MAY BE REQUIRED BY THE VILLAGE BOARD.

Regards,

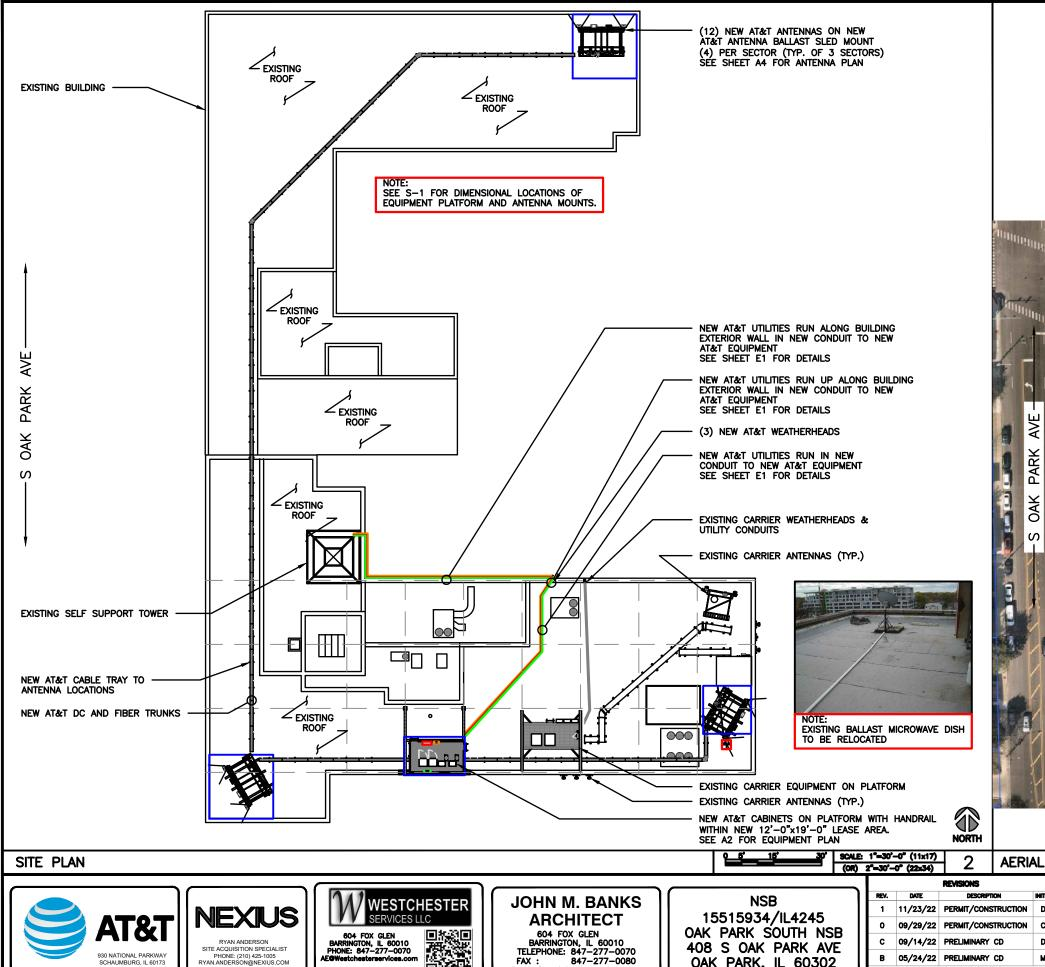
Andrew T. Flowers

Lead Estate Manager IL/WI

Mobility C&E - Illinois / Wisconsin

95 W. Algonquin Road, Arlington Heights, IL 60005

m 847.767.3048 | af8394@att.com





NORTH

408 S OAK PARK AVE OAK PARK, IL 60302

1 11/23/22 PERMIT/CONSTRUCTION DS 0 09/29/22 PERMIT/CONSTRUCTION C 09/14/22 PRELIMINARY CD B 05/24/22 PRELIMINARY CD NOT FOR CONSTRUCTION UNLESS LABELED AS CONSTRUCTION SET ") FERENT CERTIFY THAT THESE PLANS WERE PREPARED SY ME, OR UNDER MY, DIRECT SUPERVISION AND THAT, JAM A "BULL", REGISTERED, ARCHITECT UNDER THE LAWS OF THE STATE OF HENOIS"

SHEET TITLE

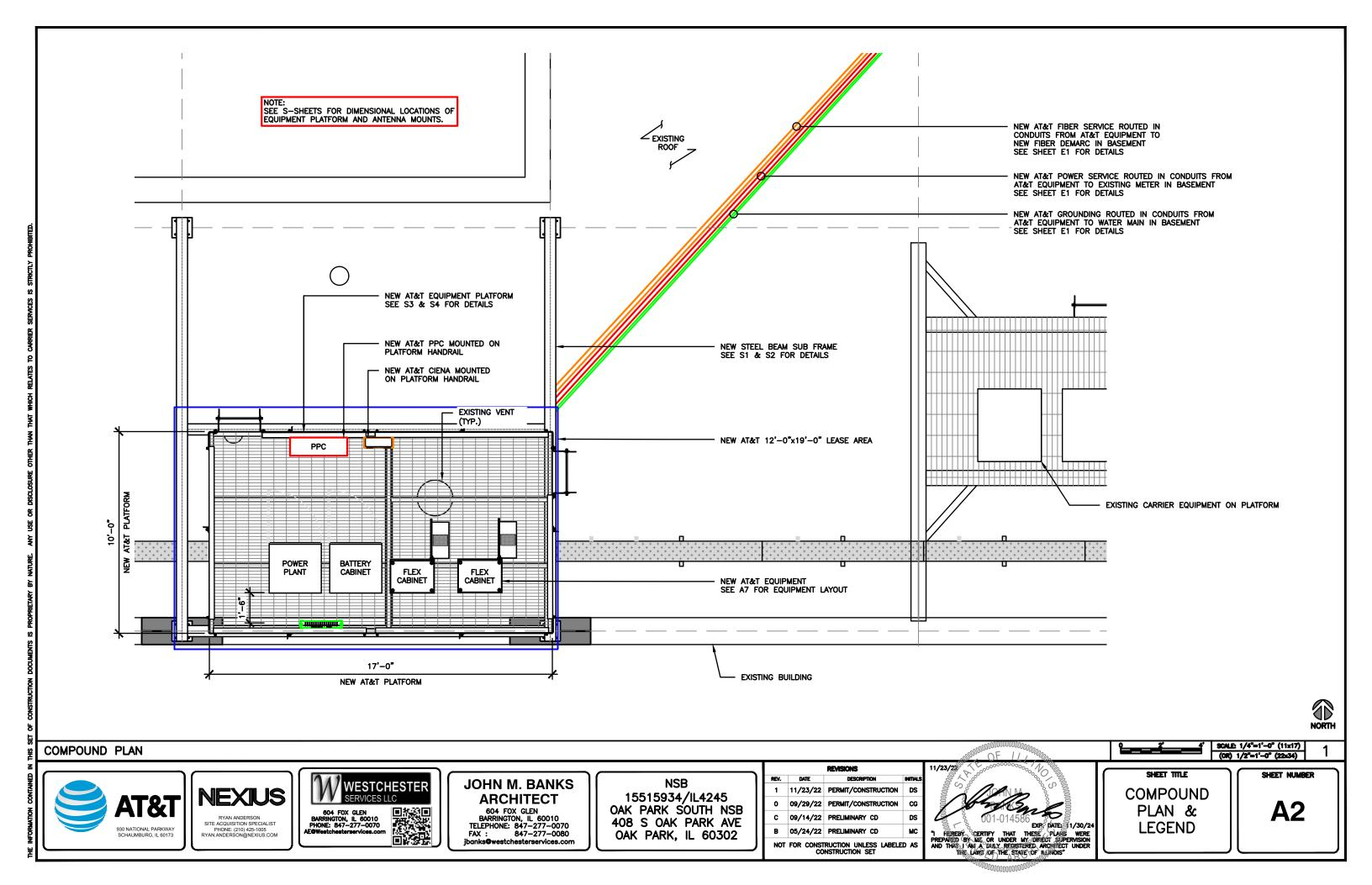
SITE PLAN

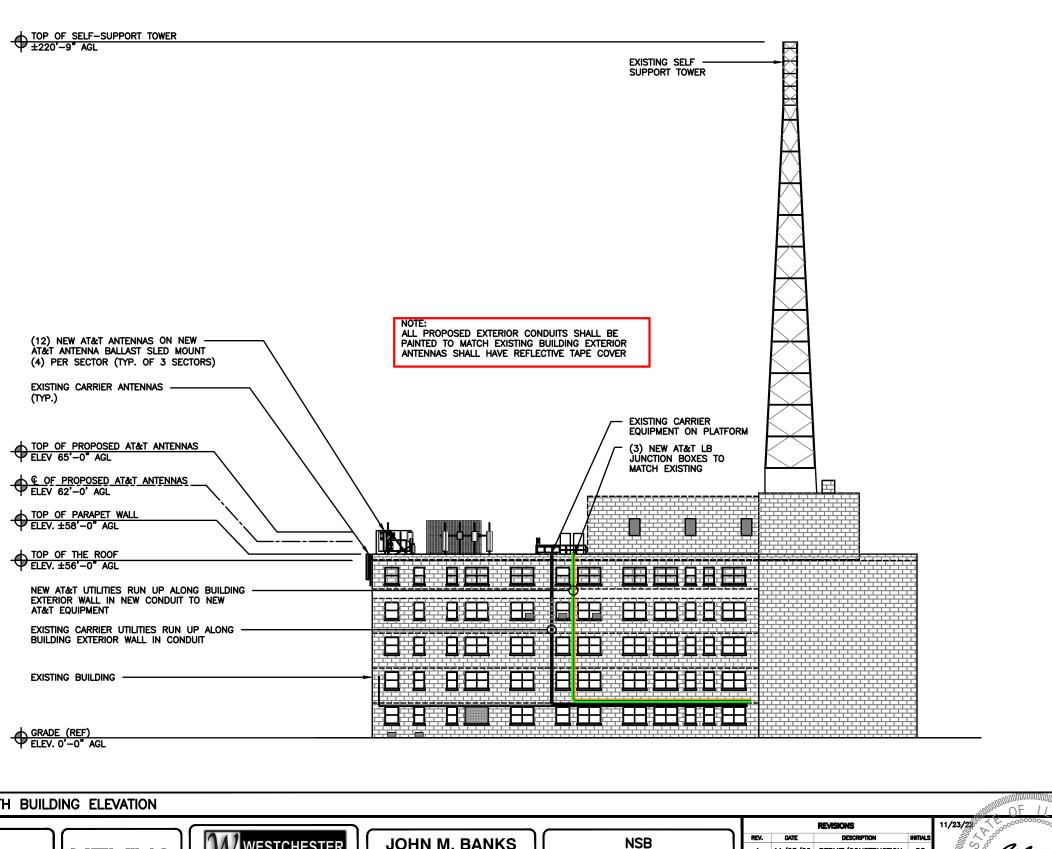
**A1** 

N.T.S.

SHEET NUMBER

604 FOX GLEN BARRINGTON, IL 60010 TELEPHONE: 847-277-0070 FAX: 847-277-0080 ibanks@westchesterservices.com





STRUCTURAL NOTES:

- I. BUILDING STRUCTURAL CALCULATIONS PREPARED BY JOHN M. BANKS ARCHITECT, DATED 09/22/2022. CONTRACTOR TO VERIFY WITH PROJECT MANAGER TO OBTAIN A COPY
- 2. CONTRACTOR TO REFER TO **BUILDING STRUCTURAL** CALCULATIONS FOR ADDITIONAL LOADS. NO ERECTION OR MODIFICATION OF BUILDING SHALL BE MADE WITHOUT APPROVAL OF STRUCTURAL

ANTENNA NOTES:

- . THE SIZE, HEIGHT, AND DIRECTION OF THE ANTENNAS SHALL BE ADJUSTED TO ACHIEVE THE AZIMUTHS SPECIFIED AND LIMIT SHADOWING AND TO MEET THE SYSTEM REQUIREMENTS.
- CONTRACTOR SHALL VERIFY HEIGHT OF THE ANTENNA WITH THE AT&T WIRELESS PROJECT MANAGER.
- 3. VERIFY TYPE AND SIZE OF TOWER LEG PRIOR TO ORDERING ANY ANTENNA MOUNT.
- 4. UNLESS NOTED OTHERWISE THE CONTRACTOR MUST PROVIDE ALL MATERIAL NECESSARY.
- 5. ANTENNA AZIMUTHS ARE DEGREES OFF OF TRUE NORTH, BEARING CLOCKWISE, IN WHICH ANTENNA FACE IS DIRECTED. ALL ANTENNAS (AND SUPPORTING STRUCTURES AS PRACTICAL) SHALL BE ACCURATELY ORIENTED IN THE SPECIFIED DIRECTION.
- 6. CONTRACTOR SHALL VERIFY ALL RF INFORMATION PRIOR TO CONSTRUCTION.
- 7. SWEEP TEST SHALL BE PERFORMED BY GENERAL CONTRACTOR AND SUBMITTED TO AT&T WIRELESS CONSTRUCTION SPECIALIST. TEST SHALL BE PERFORMED PER AT&T WIRELESS STANDARDS.

PROPOSED NORTH BUILDING ELEVATION



RYAN ANDERSON SITE ACQUISITION SPECIALIST PHONE: (210) 425-1005 RYAN.ANDERSON@NEXIUS.COM



**JOHN M. BANKS ARCHITECT** 

604 FOX GLEN BARRINGTON, IL 60010 TELEPHONE: 847-277-0070 847-277-0080 ibanks@westchesterservices.com

15515934/IL4245 OAK PARK SOUTH NSB 408 S OAK PARK AVE OAK PARK, IL 60302

1 11/23/22 PERMIT/CONSTRUCTION DS 0 09/29/22 PERMIT/CONSTRUCTION DS C 09/14/22 PRELIMINARY CD 05/24/22 PRELIMINARY CD NOT FOR CONSTRUCTION UNLESS LABELED AS

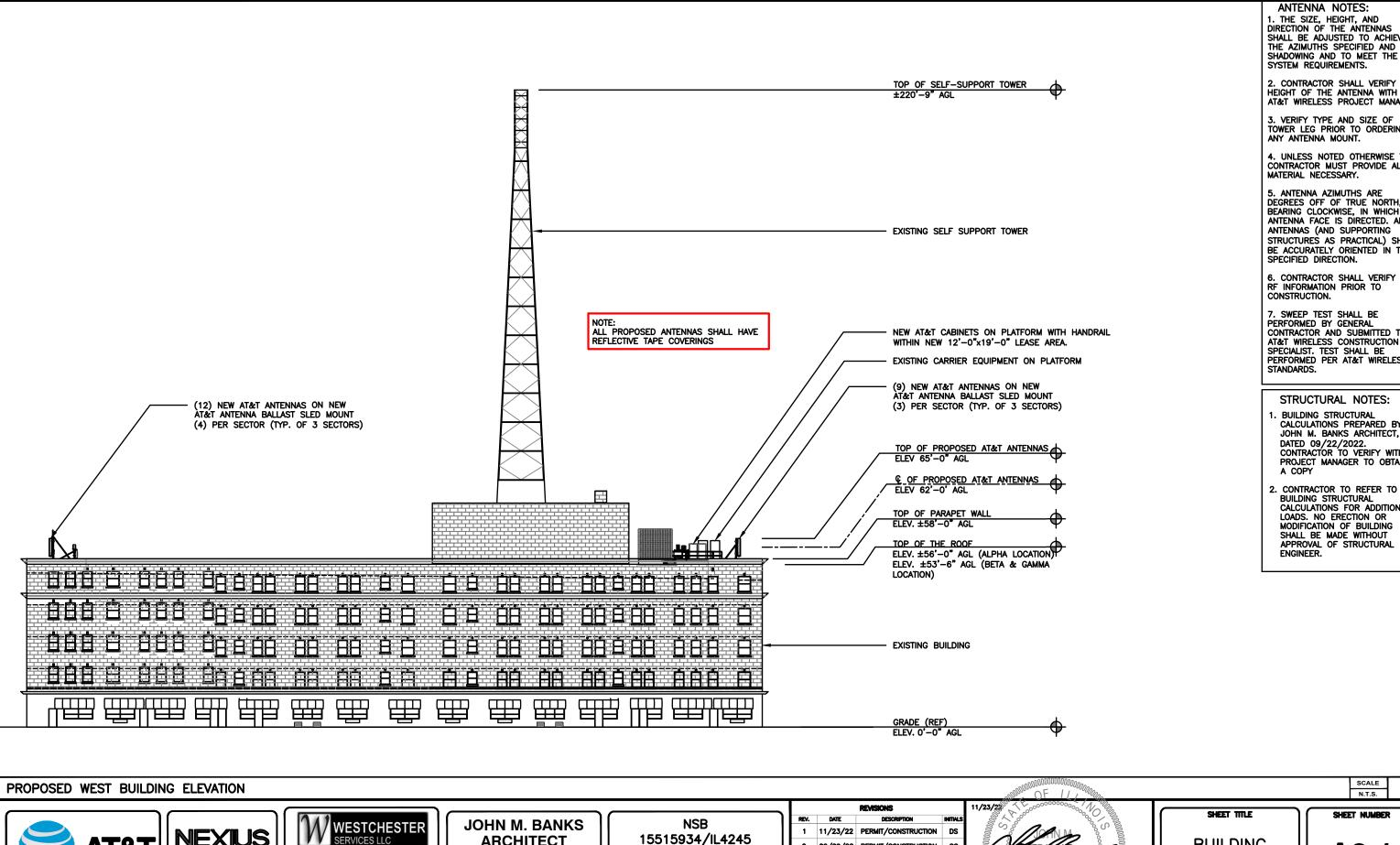


SHEET TITLE

BUILDING **ELEVATION** 

N.T.S. SHEET NUMBER

**A3** 



DIRECTION OF THE ANTENNAS SHALL BE ADJUSTED TO ACHIEVE THE AZIMUTHS SPECIFIED AND LIMIT SHADOWING AND TO MEET THE SYSTEM REQUIREMENTS.

2. CONTRACTOR SHALL VERIFY HEIGHT OF THE ANTENNA WITH THE AT&T WIRELESS PROJECT MANAGER.

3. VERIFY TYPE AND SIZE OF TOWER LEG PRIOR TO ORDERING

4. UNLESS NOTED OTHERWISE THE CONTRACTOR MUST PROVIDE ALL MATERIAL NECESSARY.

5. ANTENNA AZIMUTHS ARE DEGREES OFF OF TRUE NORTH, BEARING CLOCKWISE, IN WHICH ANTENNA FACE IS DIRECTED. ALL ANTENNAS (AND SUPPORTING STRUCTURES AS PRACTICAL) SHALL BE ACCURATELY ORIENTED IN THE

6. CONTRACTOR SHALL VERIFY ALL RF INFORMATION PRIOR TO

CONTRACTOR AND SUBMITTED TO AT&T WIRELESS CONSTRUCTION SPECIALIST. TEST SHALL BE PERFORMED PER AT&T WIRELESS

#### STRUCTURAL NOTES:

- CALCULATIONS PREPARED BY JOHN M. BANKS ARCHITECT, DATED 09/22/2022. CONTRACTOR TO VERIFY WITH PROJECT MANAGER TO OBTAIN
- BUILDING STRUCTURAL
  CALCULATIONS FOR ADDITIONAL LOADS. NO ERECTION OR MODIFICATION OF BUILDING SHALL BE MADE WITHOUT APPROVAL OF STRUCTURAL

AT&T

RYAN ANDERSON SITE ACQUISITION SPECIALIST PHONE: (210) 425-1005 RYAN.ANDERSON@NEXIUS.COM



**ARCHITECT** 604 FOX GLEN BARRINGTON, IL 60010 TELEPHONE: 847-277-0070

847-277-0080 ibanks@westchesterservices.com

15515934/IL4245 OAK PARK SOUTH NSB 408 S OAK PARK AVE OAK PARK, IL 60302

REV.	DATE	DESCRIPTION	INITIALS
1	11/23/22	PERMIT/CONSTRUCTION	DS
0	09/29/22	PERMIT/CONSTRUCTION	CG
С	09/14/22	PRELIMINARY CD	DS
В	05/24/22	PRELIMINARY CD	МС
NOT FOR CONSTRUCTION UNLESS LABELED AS CONSTRUCTION SET			



BUILDING **ELEVATION**  SHEET NUMBER

**A3.**1

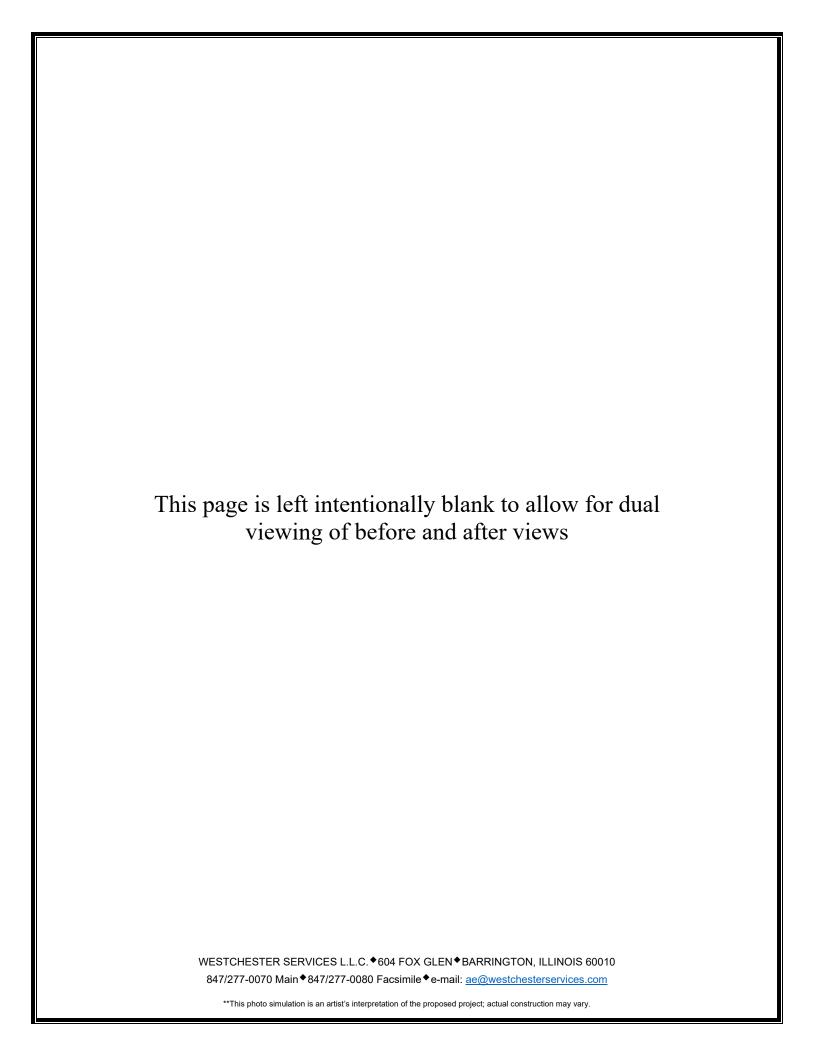
### MasTec/AT&T IL4245 / MRCHI058243 / FA# 15515934

408 S Oak Park Ave Oak Park, IL 60302



## Photo Simulations 06/15/2023

WESTCHESTER SERVICES L.L.C. ♦604 FOX GLEN BARRINGTON, ILLINOIS 60010 847/277-0070 Main \$47/277-0080 Facsimile e-mail: ae@westchesterservices.com






AT&T IL4245 / FA#15515934 View 1 - Before



AT&T IL4245 / FA#15515934 View 1 – After (Antenna enclosure not visible in this view)



AT&T IL4245 / FA#15515934 View 2 - Before



AT&T IL4245 / FA#15515934 View 2 – After



AT&T IL4245 / FA#15515934 View 3 - Before




AT&T IL4245 / FA#15515934 View 3 – After



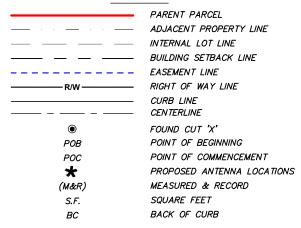
## BOUNDARY SURVEY

LOTS 8, 9, AND PART OF VACATED ALLEY IN OGDEN AND JONES SUBDIVISION



VICINITY MAP NOT TO SCALE

### **LEGEND**



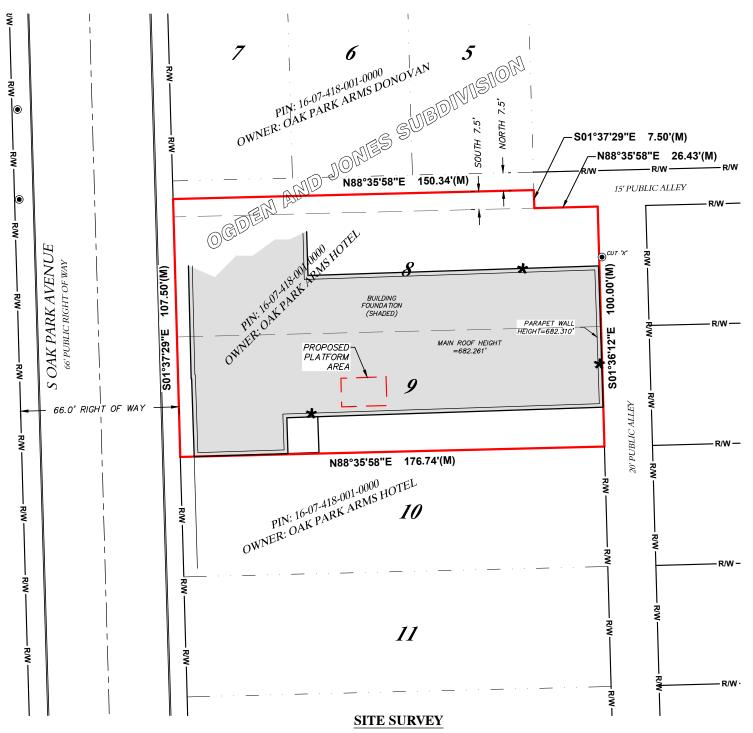
### **GENERAL NOTES**

NO SEARCH OF PUBLIC RECORDS HAS BEEN COMPLETED BY XCEL CONSULTANTS NOR WAS IT COMPLETED WITH THE AID OF A TITLE

THIS SURVEY IS FOR THE PROPOSED LEASE AREA AND THE PROPOSED EASEMENTS ONLY, AND ONLY A PARTIAL BOUNDARY SURVEY OF THE PARENT PARCEL HAS BEEN PERFORMED.

THIS PLAT IS NOT INTENDED FOR LAND TRANSFER.

THIS PROPERTY IS SUBJECT TO ANY RECORDED EASEMENTS AND/OR RIGHTS OF WAY SHOWN HEREON OR NOT.





I, JAMES A. FAETANINI, AN ILLINOIS PROFESSIONAL LAND SURVEYOR, CERTIFY THAT THE INFORMATION SHOWN HEREON WAS COMPILED USING DATA FROM AN ACTUAL FIELD SURVEY MADE UNDER MY DIRECT SUPERVISION AND THAT THE FIELD SURVEY AND THE COMPILATION OF INFORMATION SHOWN HEREIN WERE CONDUCTED IN ACCORDANCE WITH THE ILLINOIS MINIMUM STANDARDS OF PRACTICE.

James a Factanini SEPTEMBER 14, 2023

JAMES A. FAETANINI LICENSE NUMBER 035-003494 MY LICENSE RENEWAL DATE IS NOVEMBER 30, 2024 SHEETS COVERED BY THIS SEAL B-1 WESTCHESTER
SERVICES LLC
604 FOX GLEN
BARRINGTON, IL 60010
TELEPHONE: 847.277.0070
FAX: 847.277.0080
ae@westchesterservices.com

PREPARED FOR:



SURVEYED BY:

XCEL

Consultants
8300 42ND STREET WEST
ROCK ISLAND, IL 61201
(0) 309-787-9988
(F) 309-756-5540
(E) XCELOXCELCONSULTANTSINC.COM

KCEL PROJECT NUMBER: 213736

DATE

SITE SURVEY

DESCRIPTION

SITE INFORMATION: IL4245

408 S OAK PARK AVENUE OAK PARK, IL 60302 COOK COUNTY

TAX PARCEL NUMBER: 16-07-418-001-000

PROPERTY OWNER: OAK PARK ARMS 408 S OAK PARK AVE OAK PARK, IL 60302

SITE NUMBER: IL4245

DRAWN BY: KJM
CHECKED BY: BCH
SURVEY DATE: 3/15/2022
PLAT DATE: XX

SHEET TITLE:

### SITE SURVEY

THIS DOES NOT REPRESENT A BOUNDARY SURVEY OF THE PARENT PARCEL

SHEET NUMBER:

B-1